

## **Experimental Lake Erie Harmful Algal Bloom Bulletin**

National Centers for Coastal Ocean Science and Great Lakes Environmental Research Laboratory 26 September 2012; Bulletin 17

The bloom has likely diminished in the past week due to the recent cool temperatures. Please note this image is 7 days old, imagery over the past week has been cloudy. If a clear image becomes available later in the week a supplemental bulletin will be sent out. We forecast for a E-NE movement.

- Dupuy, Wynne, Briggs, Stumpf

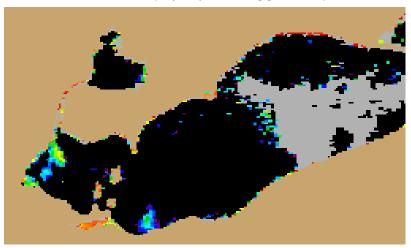


Figure 1. MODIS Cyanobacterial Index from 19 September 2012.




Figure 3. Forecast position of bloom for 29 September 2012 using GLCFS modeled currents to move the bloom from the 19 September 2012 image.

To subscribe to this bulletin, go to: http://www.glerl.noaa.gov/res/Centers/HABS/lake\_erie\_hab/signup.php


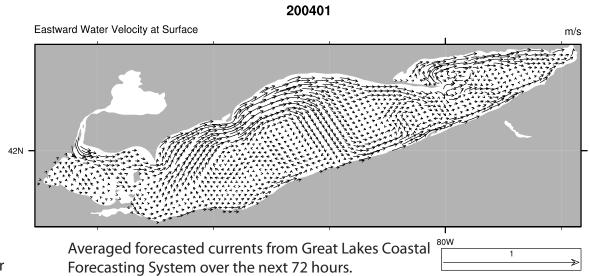
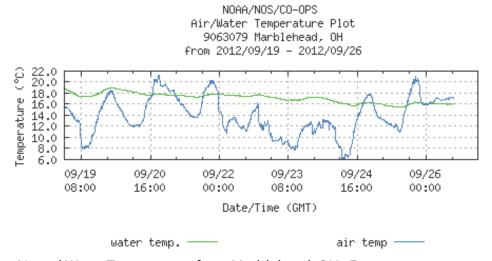
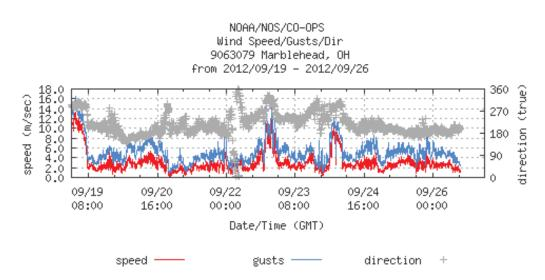


Figure 2. Nowcast position of bloom for 26 September 2012 using GLCFS modeled currents to move the bloom from the 19 September 2012 image.





Air and Water Temperature from Marblehead, OH. From: NOAA/Center for Operational Oceanographic Products and Services (CO-OPS).



Wind Speed, Gusts and Direction from Marblehead, OH. From: NOAA/Center for Operational Oceanographic Products and Services (CO-OPS).